

#### Data Paper

# Moss occurrences in Yugyd Va National Park, Subpolar and Northern Urals, European North-East Russia

Galina Zheleznova<sup>‡</sup>, Tatyana Shubina<sup>‡</sup>, Svetlana Degteva<sup>‡</sup>, Ivan Chadin<sup>‡</sup>, Mikhail Rubtsov<sup>‡</sup>

‡ Institute of Biology of Komi Scientific Centre of the Ural Branch of the Russian Academy of Sciences, Syktyvkar, Russia

Corresponding author: Tatyana Shubina (tshubina@ib.komisc.ru)

Academic editor: Yasen Mutafchiev

Received: 10 Dec 2018 | Accepted: 25 Mar 2019 | Published: 01 Apr 2019

Citation: Zheleznova G, Shubina T, Degteva S, Chadin I, Rubtsov M (2019) Moss occurrences in Yugyd Va National Park, Subpolar and Northern Urals, European North-East Russia. Biodiversity Data Journal 7: e32307.

https://doi.org/10.3897/BDJ.7.e32307

#### **Abstract**

#### Background

This study produced a dataset containing information on moss occurrences in the territory of Yugyd Va National Park, located in the Subpolar and Northern Urals, European North-East Russia. The dataset summarises occurrences noted by long-term bryological explorations in remote areas of the Subpolar and Northern Urals from 1943 to 2015 and from studies published since 1915.

The dataset consists of 4,120 occurrence records. The occurrence data were extracted from herbarium specimen labels (3,833 records) and data from published literature (287 records). Most of the records (4,104) are georeferenced.

A total of 302 moss taxa belonging to 112 genera and 36 families are reported herein to occur in Yugyd Va National Park. The diversity of bryophytes in this National Park has not yet been fully explored and further exploration will lead to more taxa.

<sup>©</sup> Zheleznova G et al. This is an open access article distributed under the terms of the Creative Commons Attribution License (CC BY 4.0), which permits unrestricted use, distribution, and reproduction in any medium, provided the original author and source are credited.

#### New information

A total of 4,120 moss occurrences records in the territory of Yugyd Va National Park were published.

## Keywords

dataset, moss occurrences, Bryophyta, field study, herbarium data, literature reports, data paper

#### Introduction

Yugyd Va National Park is the largest protected area in the Komi Republic. The area of Yugyd Va is 18,941 km² or 35% of the total area of all the Komi Republic's protected areas. Yugyd Va National Park and Pechora-llych Nature Reserve (the latter being adjacent to the southern part of the National Park) were recognised by UNESCO as a World Heritage Site, the Virgin Komi Forests, in 1995. This territory is a remnant of the largest intact forest area in Europe. This area is a refugium for many animal and plant species that are endangered or have disappeared in other places and functions as a source of genetic diversity for many boreal species' populations (Degteva and Ponomarev 2014).

The earliest data on the mosses of Yugyd Va National Park were published by the famous Russian botanist R.R. Pole (Pole 1915). His investigations were carried out in 1905 and 1907 in the Shchugor River basin in the Northern Urals. Later, Y. Tsinserling in 1926 and P.L. Gorchakovskii in 1954 collected mosses in the vicinity of Mount Sablya in the Subpolar Urals (Tsinzerling 1935, Gorchakovskiy 1958). V.B. Kuvaev collected mosses on the mountain slopes in the basins of the Shchugor River in the Northern Urals and the Kozhim River in the Subpolar Urals in 1948-1949 (Kuvaev 1970). A.P. Dyachenko conducted botanical research in 1984 on Mount Narodnaya in the Kosyu River basin in the Subpolar Urals (Dyachenko 1997, Dyachenko and Fomicheva 1986). I.D. Kildyushevskiy explored the vegetation cover of the Subpolar Urals in the Kozhym River basin in 1948-1951. Collections made in the course of these studies created the background for further accounts devoted to the moss flora of the Subpolar Urals (Kildyushevskiy 1956).

Specialists from the Institute of Biology of Komi Scientific Centre of the Ural Branch of the Russian Academy of Sciences began botanical exploration of Yugyd Va National Park in 1943. As a result, 3,829 moss occurrences were recorded from its territory by 2015 (or 93% of the known moss occurrences in the park). More than 99% of the moss samples from this protected area, stored in the SYKO Herbarium, were collected by specialists of this Institute. About 27% of the occurrences documented in the SYKO Herbarium were made by the authors of this article (Degteva S., Zheleznova G.). The following botanists took part in the identification of the mosses of Yugyd Va National Park stored in the SYKO Herbarium: Abramova A.L., Afonina O.M., Efimova S.F., Fedosov V.E., Ignatova E.A.,

Ignatov M.S., Kildyushevskiy I.D., Savich L., Shennikova M., Shlyakov R.N., Shubina T.P. and Zheleznova G.V. Authors of this paper (Zheleznova G.V., Shubina T.P.) had identified about 80% of the collection. The moss flora analyses of the Yugyd Va National Park were published in a series of works by Shubina 2007, Zheleznova 2010, Zheleznova and Shubina 2012, Zheleznova et al. 2015b, Zheleznova et al. 2015a, Zheleznova et al. 2016, Degteva 2016, Zheleznova and Shubina 2018, Zheleznova et al. 2013. Published datasets on moss occurrences in Russia, i.e. Database of Moss Flora of Russia (Ivanov et al. 2017), Cryptogamic Russian Information System (CRIS) (Melechin et al. 2013) and GBIF (GBIF.org 2018), do not contain information about moss records in the territory of Yugyd Va National Park.

Prepared according the concept of "data paper" (Chavan and Penev 2011, Penev et al. 2017), this paper aims to describe a dataset on moss occurrences in Yugyd Va National Park (Subpolar and Northern Urals) recently published by us in GBIF as a Darwin Core Archive (Zheleznova et al. 2018; see also Suppl. material 1).

## **Project description**

**Title:** Moss occurrences in Yugyd Va National Park, Subpolar and Northern Urals, European North-East Russia

Personnel: Svetlana Degteva, Tatyana Shubina

**Study area description:** Yugyd Va National Park is the largest National Park in Europe and contains an array of primary boreal (Northern) forests preserved in an almost undisturbed state. The park is located on the western slopes of the Subpolar and the Northern Urals, on the border between Europe and Asia. The Urals are a mountain range that runs almost continuously along the 60°E meridian from the Arctic Ocean coast to the Ural River and north-western Kazakhstan. The Urals are a large and important biogeographic boundary that separates the flora and fauna of the continents of Europe and Asia (Chibilev 2011).

Most landscapes within these areas are free from anthropogenic impacts, so plant communities and their dynamics exist there in their natural state. Natural succession in these forests is initiated by such disturbances as windfalls and fires. Recreational uses of the park include rafting, boating and hiking in the summer and Nordic skiing in the winter. Due to the remote location of the park, the amount of tourism there is still quite low.

**Design description:** The study of the flora and vegetation diversity of terrestrial ecosystems in the park was performed with an integrated approach at both community and species levels. The standard methods of plant systematics, geobotany and phytogeography were used. Important "Plant Areas" were studied by describing plant communities along altitudinal gradients from watercourses to their watersheds. The results of this study were documented in the Herbarium (SYKO) of the Institute of Biology of Komi Scientific Centre of the Ural Branch of the Russian Academy of Sciences.

A dataset was prepared from data published in scientific literature and acquired from the moss collection of the Herbarium (SYKO). The earliest collections examined came from 1943 and the most recent from 2015. For each species, information is given on the catalogue number, including herbarium label data from the moss collection of the Herbarium (SYKO), associated references, basis of record, geographic locality, verbatim locality, geographic coordinates, collection date, collector and person who identified the specimen ("identified by").

**Funding:** The Ministry of Education and Science of the Russian Federation. Project N 18-4-4-14 (AAAA-A17-117112270073-0) of the Ural Branch of the Russian Academy of Sciences Complex Programme "Diversity of the main components of ecosystems along the latitudinal and altitudinal gradients of the Northern and the Subpolar Urals' western macroslopes" and Project N AAAA-A19-119011790022-1 "The diversity of flora and vegetation of the Subpolar Urals' Western macroslope".

# Sampling methods

Study extent: This study was carried out in the foothills and mountain landscapes of the Subpolar Urals, in the basins of four first-order tributaries of the Pechora River: the Kozhim River (in the Rosomakha, Maldynyrd, Zapadnye Saledy, Yuasnyrd, Maldyiz and Obeiz mountain ranges), the Kosyu River (in the Vostochnye Saledy and Kolokolenny mountain ranges), the Bolshaya Synya River (on Sablinskiy ridge) and the upper stream of the Shchugor River. The major tributaries of the Kozhim River studied were the Balbanyu River, Limbekoyu River and Syvyu River. In the Kosyu River basin, the territories near its major tributary (the Vangyr River) and near the lakes Mezhgornye and Okunevye were studied. In the basin of the upper stream of the Bolshaya Synya River, the areas adjacent to its tributaries, including the Voyvozh-Synya River and the Lunvozh-Synya River, were studied.

Mosses of the Northern Urals were collected in the basin of the Shchugor River (in the Telpos and Sumk-Ner mountain ranges and on the mountains Telpos-iz, Yank-Kart-Tump, Vay-Khury-Tump and Khodymalya-Tump) and two of its tributaries: the Podcherem River (Pelener Mountain) and the Telpos River.

Sampling description: The authors contributing to the dataset used standard methods of mosses collection. The collecting localities were arbitrarily chosen in an attempt to include the largest number of different floristic associations and landscape forms in the samples. To achieve this purpose, a net of radial routes around each field base camp was planned. Short descriptions of plant communities were made in the localities of mosses collection. Moss samples were collected once and on each type of substrate.

In addition to the authors' collections, the dataset includes information on moss occurrences obtained from literature (Dyachenko 1997, Dyachenko and Fomicheva 1986, Gorchakovskiy 1958, Kildyushevskiy 1956, Kuvaev 1970, Pole 1915, Tsinzerling 1935). More than 92% of the occurrence records were based on preserved samples from the

Herbarium (SYKO) (Table 1). Some records (412) from locations adjacent to the border of the National Park were also included in the dataset.

Table 1.		
Data sources for the dataset of moss occurrences in Yugyo	I Va National Park.	
Data source	Number of records	Number of species
Dyachenko 1997	8	5
Dyachenko and Fomicheva 1986	1	1
Gorchakovskiy 1958	2	2
Kildyushevskiy 1956	37	36
Kuvaev 1970	65	48
Pole 1915	171	98
Tsinzerling 1935	3	3
Number of species not present in the Herbarium (SYKO) collection		37
Subtotal	287	146
Herbarium collection	3833	265
Total	4120	302

**Quality control:** The data were collected and identified by bryologists from the Institute of Biology of Komi Scientific Centre of the Ural Branch of the Russian Academy of Sciences. Some moss specimens were identified by taxonomic specialists from the Komarov Botanical Institute of the Russian Academy of Sciences, the Faculty of Biology of Lomonosov Moscow State University and the Tsitsin Main Botanical Garden of the Russian Academy of Sciences.

Step description: On each herbarium label, the following fields were filled out: "Scientific name", "Locality" (with geographic coordinates), "Habitat", "Substrate", "Collector name", "Determined by" (identification), "Collection date" and "Catalogue Number". For the data obtained from literature, the descriptions given by the author(s) were converted into these herbarium label fields when possible. The dataset fields' names were chosen according to Darwin Core (Wieczorek et al. 2012) and include the following: «occurrenceID», «institutionID», «collectionCode», «catalogNumber», «associatedReferences», «basisOfRecord», «kingdom», «phylum», «class», «family», «genus», «scientificName», «scientificNameAuthorship», «infraspecificEpithet», «specificEpithet», «taxonRank», «country», «countryCode», «recordedBy», «day», «month», «year», «locality», «identifiedBy», «decimalLatitude», «decimalLongitude», «coordinatePrecision», «coordinateUncertaintyInMeters», «georeferencedBy», «geodeticDatum».

References to the published literature, from which data were obtained for the checklist compilation, are presented in the "citations" section of the metadata. The herbarium label data were taken from the moss collection of the Herbarium (SYKO). All occurrence records were merged into one Microsoft Excel worksheet. The species names given were determined according to the Check-list of mosses of East Europe and North Asia (Ignatov et al. 2006). The unique values from the "Species" field were used as a preliminary Yugyd Va National Park mosses checklist. The preliminary checklist was verified on the "taxonomic name resolution service" (Boyle et al. 2013) with the help of the "taxize" package in the R environment (Chamberlain and Szocs 2013).

In most cases, georeferencing was performed using paper maps of different scales. The maps were in the Kavrayskiy projection and SK-42 reference system. Maps with a 1:500000 scale were used for obtaining coordinates with 1-minute precision (3,903 occurrences). Maps with a scale of 1:100000 were used for obtaining 1-second-precision coordinates (269 occurrences). The remaining 22 occurrences were left ungeoreferenced because of the ambiguity of the locality description. All coordinates were transformed in the WGS 84 reference system with QGIS software. The coordinate uncertainty in metres for each occurrence was calculated with the Georeferencing Calculator (Wieczorek and Wieczorek 2015).

# Geographic coverage

**Description:** The length of Yugyd Va National Park is 280 km from North to South and 120 km from West to East. It is located on the western macroslopes of the Subpolar and Northern Urals (Fig. 1).

The Subpolar Urals are part of the Ural Mountains and run from the headwaters of the Lyapin (Khulga) River in the north (65°40'N) to Telposiz Mountain in the south (64°0'N). The mountainous area covers about 32,000 km². There are two main watersheds of the Subpolar Urals: Narodo-Itinsky in the east, with a length of more than 100 km and Issledovatelsky in the west, with a length of more than 150 km. The northern continuation of the Issledovatelsky Range is the Rossomakha Ridge. Traces of glaciation are manifested in the large irregularities of these ridges. The slopes of the mountains are composed of stone placers. The Subpolar Urals are characterised by ridges with high altitudes and alpine landforms. The average height of the peaks is 1300-1400 m. The highest point of the Urals is located at Narodnaya Mountain (1,896 m). The Subpolar Urals have a pronounced asymmetry in their slopes: the eastern slopes of the Subpolar Urals gradually pass into the lowland wetlands of the West Siberian Lowland region, whereas the ridges of the western slopes end abruptly at the Pechora Plain (Chibilev 2011, Taskaev 2006).

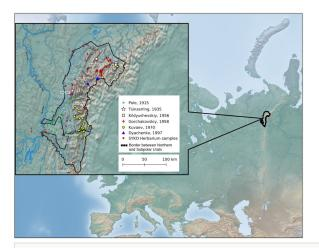


Figure 1. doi

The location of Yugyd Va National Park and moss sampling localities within the park. The collection locations of the preserved samples from the Herbarium (SYKO) examined are shown as red dots, while the localities of data obtained from literature are shown as other symbol types. The base map was made with Natural Earth (naturalearthdata.com). The contour relief and river data for Yugyd Va National Park region were obtained from the Institute of Biology of Komi Scientific Centre of the Ural Branch of the Russian Academy of Sciences (ib.komisc.ru). The map was prepared for publication by the authors of the article.

The Northern Urals begin at the northern foothills of Telposiz Mountain (1,617 m, 63°55'N) and stretch in a southward direction to Lyalinsky Kamen Mountain (851 m, 59°15'N). The Northern Urals are characterised by having a smooth topography with a maximum elevation of not more than 1,619 m above sea level (Telposiz Mountain). Along the western side of the Northern Urals, there is a long strip of foothills, most of which only rise 200-300 m above sea level (Chibilev 2011, Taskaev 2006).

The rivers in these regions mainly flow through a narrow valley in which floodplains are often poorly expressed. The bottoms of the rivers are covered by pebbles and rocks.

The vertical zonation of the Subpolar and Northern Urals consists of four belts: dark coniferous taiga, light forest belt, mountain tundra and a cold goltsy desert belt. The vegetation of the mountainous dark coniferous taiga is formed mainly by *Picea obovata* and *Betula pubescens* mixed with *Abies sibirica* and *Pinus sibirica*. These forests differ from the plain dark coniferous taiga by there being less waterlogging, with a predominance of green moss and herb vegetation types. The vegetation cover of the light forest belt has a high level of diversity. Here, the complex of light forests, bushes and meadows is presented. The upper boundary of forests is formed by *Picea obovata*, *Abies sibirica*, *Pinus sibirica*, *Betula pubescens* and *Larix sibirica*. The timber line in the Southern part of the park passes at an altitude of about 700 m and, in the Northern part, it falls to 400–200 m. Bushes are represented by communities from *Salix* species, *Betula nana*, *Juniperus sibirica* (in the Southern part of the reserve) and *Duschekia fruticosa* (in the Northern part).

Mountain meadows do not cover large areas and establish mainly ecotopes with rich and humid soils at stream runoffs, valleys and the borders of the stony fields. Mountain tundra communities are located at flat plates and mountain terraces of the upper part of slopes. The cold goltsy desert belt in the Subpolar Urals begins at 300–700 m, in the Northern Urals – at 1000–1100 m (Chibilev 2011, Taskaev 2006).

The climate in this part of the Urals is strongly continental. The meridional location of the ridges has a significant effect on the climate by preventing the movement of moist air masses from west to east. The Subpolar and Northern Urals are distinguished from other parts of the Urals by the relatively abundant precipitation they receive (up to 1,500 mm per year). Most of the precipitation falls in the summer months, from June to August (40-50%). In winter, about 30-40% of the annual precipitation falls. The average monthly temperature of the coldest month (January) in these mountains ranges from -18°C to -20°C, while that of the warmest month (July) is +10°C. The duration of the summer period is 60-75 days (Ponomarev and Pystina 2009)

Coordinates: 63.178 and 65.815 Latitude: 58.712 and 61.479 Longitude.

## Taxonomic coverage

Description: All mosses were identified to species.

The coverage of the checklist spans the phylum Bryophyta. The highest number of records are from the Bryopsida (84.5%), followed by the Sphagnopsida (8.9%), Polytrichopsida (5.3%), Andreaeopsida (1%) and Tetraphidopsida (0.3%). The top ten families, in terms of the number of species included, comprise about 62% of the species. The top ten families, in terms of the number of occurrences recorded, comprise 77% of the occurrences (Table 2). Of these two groups of top ten families, 60% were included in both groups (Figs 2, 3).

Tal	ole	2.
. ~.		

Taxonomic distribution of species and species occurrences amongst families in the dataset. Families are listed in order of the total number of their species included in the dataset. Taxonomy follows Ignatov et al. 2006.

Family	Number of species	Records
Sphagnaceae	27	560
Dicranaceae	26	512
Mniaceae	22	190
Amblystegiaceae	21	126
Brachytheciaceae	19	149

Grimmiaceae	16	162
Polytrichaceae	16	475
Bryaceae	13	88
Mielichhoferiaceae	13	107
Plagiotheciaceae	13	40
Calliergonaceae	10	248
Hylocomiaceae	7	502
Scorpidiaceae	7	175
Aulacomniaceae	2	207
Subtotal	212	3541
Total (including other 22 families)	302	4120

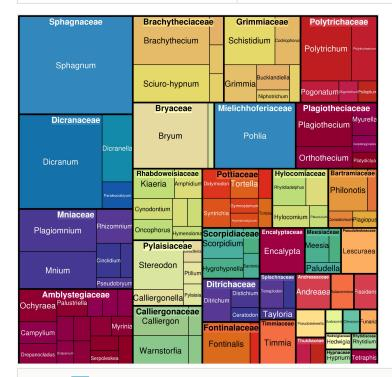


Figure 2. doi

Taxonomic distribution of species amongst moss families in the dataset. The figure was prepared with the "treemap" package in R (Tennekes 2017)

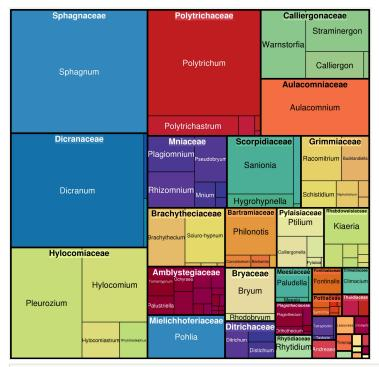


Figure 3. doi
Taxonomic distribution of occurrences amongst moss families in the dataset. The figure was prepared with the "treemap" package in R (Tennekes 2017).

The moss flora of Yugyd Va National Park contains a high number of species, especially taking into account the fact that surveys of the whole territory have not yet been concluded because of the inaccessibility of the region. Although the present survey cannot be considered as complete, the high number of recorded taxa, 302 species belonging to 112 genera and 36 families, already points towards richness of the moss flora of the area. Most of the species are typical members of the Boreal and Holarctic bryoflora and endemic taxa were not recorded. According to available data, the known moss flora of Yugyd Va National Park comprises 60% of the entire known moss flora of the Komi Republic (Zheleznova and Shubina 2012), 25.6% of that of Russia (Ivanov et al. 2017), 16.3% of that of Europe and 1.5% of that of the world (GBIF.org 2018). In the investigated territory, 17 rare species of mosses that are included in the Red Data Book of the Komi Republic (Taskaev 2009) have been revealed and three of these species (Stereodon plicatulus, Bryum rutilans and Pseudocalliergon lycopodioides) are included in the Red Data Book of European Bryophytes (European Committee for the Conservation of Bryophytes (ECCB) 1995).

#### Taxa included:

Rank	Scientific Name
phylum	Bryophyta

class	Bryopsida
class	Sphagnopsida
class	Polytrichopsida
class	Tetraphidopsida
class	Andreaeopsida
family	Amblystegiaceae
family	Andreaeaceae
family	Aulacomniaceae
family	Bartramiaceae
family	Brachytheciaceae
family	Bryaceae
family	Buxbaumiaceae
family	Calliergonaceae
family	Climaciaceae
family	Dicranaceae
family	Ditrichaceae
family	Encalyptaceae
family	Fissidentaceae
family	Fontinalaceae
family	Funariaceae
family	Grimmiaceae
family	Hedwigiaceae
family	Hylocomiaceae
family	Hypnaceae
family	Meesiaceae
family	Mniaceae
family	Mielichhoferiaceae
family	Plagiotheciaceae
family	Polytrichaceae
family	Pottiaceae
family	Pseudoleskeaceae

family	Pylaisiaceae
family	Pseudoleskeellaceae
family	Rhabdoweisiaceae
family	Rhytidiaceae
family	Scorpidiaceae
family	Sphagnaceae
family	Splachnaceae
family	Tetraphidaceae
family	Thuidiaceae
family	Timmiaceae

# Temporal coverage

Notes: 1905-07-01 through 2015-07-30

## Collection data

Collection name: Научный гербарий Института биологии Коми НЦ УрО РАН (SYKO). Коллекция мохообразных/Scientific Herbarium of the Institute of Biology Komi Science Centre

Parent collection identifier: <a href="http://ckp-rf.ru/usu/507466/?sphrase">http://ckp-rf.ru/usu/507466/?sphrase</a> id=7852290

Specimen preservation method: dried and pressed

# Usage rights

Use license: Other

IP rights notes: This work is licensed under a Creative Commons Attribution (CC-BY) 4.0

License.

#### Data resources

Data package title: Moss occurrences in Yugyd Va National Park, Subpolar and Northern

Urals, European North-East Russia

Resource link: <a href="http://ib.komisc.ru:8088/ipt/resource?r=mosses">http://ib.komisc.ru:8088/ipt/resource?r=mosses</a> occurrence yugyd va

Alternative identifiers: <a href="doi.org/10.15468/kfeugm">doi.org/10.15468/kfeugm</a>

Number of data sets: 1

Data set name: Moss occurrences in Yugyd Va National Park, Subpolar and Northern

Urals, European North-East Russia

Character set: utf8

Download URL: <a href="http://ib.komisc.ru:8088/ipt/resource?">http://ib.komisc.ru:8088/ipt/resource?</a>

r=mosses occurrence yugyd va&v=1.4

Data format: Darwin Core

**Description:** This study produced a dataset containing information on moss occurrences in the territory of Yugyd Va National Park, located in the Subpolar and Northern Urals, European North-East Russia. The dataset summarises occurrences noted by long-term bryological explorations in remote areas of the Subpolar and Northern Urals from 1943 to 2015 and from studies published since 1915. The dataset consists of 4,120 occurrence records. The occurrence data were extracted from herbarium specimen labels (3,833 records) and data from published literature (287 records). Most of the records (4,104) are georeferenced.

Column label	Column description
occurrenceID	An identifier for the Occurrence (as opposed to a particular digital record of the occurrence).
institutionID	An identifier for the institution having custody of the object(s) or information referred to in the record. The identifier was taken from the Global Registry of Biodiversity Repositories ( <a href="http://grbio.org">http://grbio.org</a> ).
collectionCode	The name, acronym, coden or initialism identifying the collection or dataset from which the record was derived. The identifier was taken from registry such as the Global Registry of Biodiversity Repositories
catalogNumber	An identifier (preferably unique) for the record within the dataset or collection.
associatedReferences	A list (concatenated and separated) of identifiers (publication, bibliographic reference, global unique identifier, URI) of literature associated with the Occurrence.
basisOfRecord	Recommended best practice is to use the standard label of one of the Darwin Core classes.
kingdom	The full scientific name of the kingdom in which the taxon is classified.
phylum	The full scientific name of the phylum or division in which the taxon is classified.
class	The full scientific name of the class in which the taxon is classified.
family	The full scientific name of the family in which the taxon is classified.

genus	The full scientific name of the genus in which the taxon is classified.
scientificName	The full scientific name, with authorship and date information, if known. When forming part of an Identification, this should be the name in the lowest level taxonomic rank that can be determined. This term should not contain identification qualifications, which should instead be supplied in the IdentificationQualifier term.
specificEpithet	The name of the first or species epithet of the scientificName.
scientificNameAuthorship	The authorship information for the scientificName formatted according to the conventions of the applicable nomenclaturalCode.
infraspecificEpithet	The name of the lowest or terminal infraspecific epithet of the scientificName, excluding any rank designation.
taxonRank	The taxonomic rank of the most specific name in the scientificName.
country	The name of the country or major administrative unit in which the Location occurs.
countryCode	The standard code for the country in which the Location occurs.
recordedBy	A person, group or organisation responsible for recording the original Occurrence.
day	The integer day of the month on which the Event occurred.
month	The ordinal month in which the Event occurred.
year	The four-digit year in which the Event occurred, according to the Common Era Calendar.
locality	The specific description of the place. Less specific geographic information can be provided in other geographic terms (higherGeography, continent, country, stateProvince, county, municipality, waterBody, island, islandGroup). This term may contain information modified from the original to correct perceived errors or standardise the description.
identifiedBy	A list (concatenated and separated) of names of people, groups or organisations who assigned the Taxon to the subject.
decimalLatitude	The geographic latitude (in decimal degrees, using the spatial reference system given in geodeticDatum) of the geographic centre of a Location. Positive values are north of the Equator, negative values are south of it. Legal values lie between -90 and 90, inclusive.
decimalLongitude	The geographic longitude (in decimal degrees, using the spatial reference system given in geodeticDatum) of the geographic centre of a Location. Positive values are east of the Greenwich Meridian, negative values are west of it. Legal values lie between -180 and 180, inclusive.
coordinatePrecision	A decimal representation of the precision of the coordinates given in the decimalLatitude and decimalLongitude.

coordinateUncertaintyInMetres	The horizontal distance (in metres) from the given decimalLatitude and decimalLongitude describing the smallest circle containing the whole of the Location. Leave the value empty if the uncertainty is unknown, cannot be estimated or is not applicable (because there are no coordinates). Zero is not a valid value for this term.
georeferencedBy	A list (concatenated and separated) of names of people, groups or organisations who determined the georeference (spatial representation) for the Location.
geodeticDatum	The ellipsoid, geodetic datum or spatial reference system (SRS) upon which the geographic coordinates given in decimalLatitude and decimalLongitude is based.

#### Additional information

Zheleznova G, Shubina T, Degteva S, Rubtsov M, Chadin I (2018) Moss occurrences in Yugyd Va National Park, Subpolar and Northern Urals, European North-East Russia. v1.3. Institute of Biology of Komi Scientific Centre of the Ural Branch of the Russian Academy of Sciences. Dataset/Occurrence. <a href="http://ib.komisc.ru:8088/ipt/resource?r=mosses">http://ib.komisc.ru:8088/ipt/resource?r=mosses</a> occurrence <a href="http://ib.komisc.ru:8088/ipt/resource?r=mosses">yugyd va&v=1.3</a>

## Acknowledgements

The publication was prepared with support of project no. 18-4-4-14 (AAAA-A17-117112270073-0) of the Ural Branch of the Russian Academy of Sciences Complex Programme "Diversity of the main components of ecosystems along the latitudinal and altitudinal gradients of the Northern and the Subpolar Urals' western macroslopes".

#### Author contributions

- G. Zheleznova moss sample collection, species identification, data preparation, manuscript editing
- T. Shubina species identification, data preparation, manuscript editing
- S. Degteva moss sample collection, manuscript editing
- I. Chadin data preparation, georeferencing, manuscript editing
- M. Rubtsov data preparation, georeferencing

#### References

- Boyle B, Hopkins N, Lu Z, Raygoza Garay JA, Mozzherin D, Rees T, Matasci N, Narro ML, Piel WH, Mckay SJ, Lowry S, Freeland C, Peet RK, Enquist BJ (2013) The taxonomic name resolution service: an online tool for automated standardization of plant names. BMC Bioinformatics 14 (1): 16. https://doi.org/10.1186/1471-2105-14-16
- Chamberlain S, Szocs E (2013) taxize: Taxonomic search and retrieval in R.
   F1000Research. <a href="http://f1000research.com/articles/2-191/v2">http://f1000research.com/articles/2-191/v2</a>. Accessed on: 2018-11-11.
- Chavan V, Penev L (2011) The data paper: a mechanism to incentivize data publishing in biodiversity science. BMC Bioinformatics 12 <a href="https://doi.org/10.1186/1471-2105-12-s15-s2">https://doi.org/10.1186/1471-2105-12-s15-s2</a>
- Chibilev A (2011) The Ural: Natural diversity and the Euroasian border. UB RAS, Yekaterinburg, 1-132 pp. [In Russian]. [ISBN 978-5-7691-2215-6]
- Degteva S (Ed.) (2016) Flora, lichenobiota and mycobiota of protected landscapes of Kosju and Bolshaya Synya river basins (the Subpolar Urals Yugyd Va National Park).
   KMK Scientific Press Ltd, Moscow, 483 pp. [In Russian]. [ISBN 978-5-9908165-3-4]
- Degteva SV, Ponomarev VI (Eds) (2014) Cadastre of especially protected natural territories of the Komi Republic. Komi Scientific Centre of Ural Branch of Russian Academy of Sciences, Syktyvkar, 1-428 pp. [In Russian]. [ISBN 978-5-89606-523-4]
- Dyachenko AP, Fomicheva LN (1986) Flora of mosses of the most visited areas of the Sablya range mountain. In: Gorchakovskiy PL (Ed.) Mountain ecosystems of the Urals and problems of environmental management. Ural Branch of Academy of Sciences of the USSR, Sverdlovsk, 18 pp. [In Russian].
- Dyachenko AP (1997) Moss Flora of the Urals. Part 1: History of study. Abstract.
   Taxonomic analysis. Urals State Pedagogical University, Ekaterinburg, 1-264 pp. [In Russian].
- European Committee for the Conservation of Bryophytes (ECCB) (1995) Red Data Book of European bryophytes. European Committee for the Conservation of Bryophytes (ECCB), Trondheim, 1-291 pp. [ISBN 82-993645-0-7]
- GBIF.org (2018) GBIF Home Page. <a href="https://www.gbif.org">https://www.gbif.org</a>. Accessed on: 2018-11-11.
- Gorchakovskiy PL (1958) Vegetation of the Sablya range mountain at the Subarctic Urals. In: Tikhomirov BA (Ed.) Vegetation of the Far North and its development. 3.
   Academy of Sciences of the USSR, Moscow-Leningrad, 95-127 pp. [In Russia].
- Ignatov M, Afonina O, Ignatova E, Abolina AA, Akatova T, Baisheva E, Bardunov L, Baryakina EA, Belkina O, Bezgodov A, Boychuk M, Cherdantseva V, Czernyadjeva I, Doroshina G, Dyachenko A, Fedosov V, Goldberg IL, Ivanova EI, Jukoniene II, Kannukene LI, Kazanovsky S, Kharzinov ZK, Kurbatova LE, Maksimov A, Mamatkulov UK, Manakyan V, Maslovsky OM, Napreenko MG, Otnyukova T, Partyka LY, Pisarenko O, Popova N, Rykovsky GF, Tubanova D, Zheleznova G, Zolotov V (2006) Checklist of mosses of East Europe and North Asia. Arctoa 15 (1): 1-130. <a href="https://doi.org/10.15298/arctoa.15.01">https://doi.org/10.15298/arctoa.15.01</a>
- Ivanov OV, Kolesnikova MA, Afonina OM, Akatova TV, Baisheva EZ, Belkina OA, Bezgodov AG, Czernyadjeva IV, Dudov SV, Fedosov VE, Ignatova EA, Ivanova EI, Kozhin MN, Lapshina ED, Notov AA, Pisarenko OY, Popova NN, Savchenko AN, Teleganova VV, Ukrainskaya GY, Ignatov MS (2017) The database of the moss flora of Russia. Arctoa 26 (1): 1-10. https://doi.org/10.15298/arctoa.26.01

- Kildyushevskiy ID (1956) To the moss flora of the Subpolar Urals. In: Savich V (Ed.)
   Proceedings of Komarov Botanical Institute of the Russian Academy of Sciences. 11.
   Academy of Sciences of the USSR, Leningrad, 313-332 pp. [In Russian].
- Kuvaev VB (1970) Lichens and mosses of the Polar Urals and adjacent plains. In:
   Gorchakovskiy PL (Ed.) Cryptogamic plants of the Urals. Proceedings of Institute of
   Plant and Animal ecology Ural Branch of Academy of Sciences of the USSR. 70. Ural
   Branch of Academy of Sciences of the USSR, Sverdlovsk, 61-92 pp. [In Russian].
- Melechin AV, Davydov DA, Shalygin SS, Borovichev EA (2013) Open information system on biodiversity cyanoprokaryotes and lichens CRIS (Cryptogamic Russian Information System). Bulletin of Moscow Society of Naturalists 118 (6): 51-56. [In Russian]. URL: <a href="http://herba.msu.ru/russian/journals/bmsn/archive/moip">http://herba.msu.ru/russian/journals/bmsn/archive/moip</a> 2013 118 6.pdf
- Penev L, Mietchen D, Chavan V, Hagedorn G, Smith V, Shotton D, Tuama ÉÓ, Senderov V, Georgiev T, Stoev P, Groom Q, Remsen D, Edmunds S (2017) Strategies and guidelines for scholarly publishing of biodiversity data. Research Ideas and Outcomes 3: e12431. https://doi.org/10.3897/rio.3.e12431
- Pole RR (1915) Materials for knowledge of the vegetation of Northern Russia. To the flora of mosses of the North of Russia. Proceedings of the Imperial Botanic garden of Peter the Great, Petrograd, 1-148 pp. [In Russian].
- Ponomarev VI, Pystina TN (Eds) (2009) Biological diversity of the Ural Pechora Basin Region. Institute of Biology of Komi Scientific Centre of the Ural Branch of the Russian Academy of Sciences, Syktyvkar, 1-264 pp. [In Russian]. [ISBN 978-5-89-606-395-7]
- Shubina T (2007) Mosses. In: Ponomarev V (Ed.) Wildlife of Malyi Patok river basin.
   Institute of Biology Komi Sci. Centre Ur. Br. RAS, Syktyvkar, 85-96 pp. [In Russian].
   [ISBN 978-5-89606-346-9].
- Taskaev A (Ed.) (2009) Red Data Book of the Komi Republic. Publishing Centre Design. Information. Cartography, Moscow-Syktyvkar, 1-791 pp. [In Russian]. URL: <a href="https://ib.komisc.ru/add/rb/">https://ib.komisc.ru/add/rb/</a> [ISBN 978-5-7934-0306-1]
- Taskaev AI (Ed.) (2006) Virgin forests of Komi. The UNESCO world cultural and natural heritage site. Publishing Centre Design. Information. Cartography, Moscow, 1-288 pp. [ISBN 5-287-00378-1]
- Tennekes M (2017) treemap: Treemap Visualization. R package version 2.4-2. <a href="https://creativecommons.org/package=treemap">https://creativecommons.org/package=treemap</a>. Accessed on: 2018-11-11.
- Tsinzerling YD (1935) The vegetation of the array of the Sablya range mountain. In:
   Kolesnik SV (Ed.) Ural. Polar regions. Proceedings of glacial expeditions. 4. Central
   Administration of the Hydrometeorological Service, Leningrad, 75-86 pp. [In Russian].
- Wieczorek C, Wieczorek J (2015) Georeferencing Calculator (version 20160929). <a href="http://manisnet.org/gci2.html">http://manisnet.org/gci2.html</a>. Accessed on: 2018-10-26.
- Wieczorek J, Bloom D, Guralnick R, Blum S, Döring M, Giovanni R, Robertson T, Vieglais D (2012) Darwin Core: An evolving community-developed biodiversity data standard. PLoS One 7 (1): e29715. <a href="https://doi.org/10.1371/journal.pone.0029715">https://doi.org/10.1371/journal.pone.0029715</a>
- Zheleznova G (2010) Mosses of Northern part of the National Park «Yugyd Va». In:
   Patova E (Ed.) Biodiversity of water and land ecosystems of the Kozhym river basin
   (Northern part of the National Park «Yugyd Va»). Institute of Biology Komi Sci. Centre
   Ur. Br. RAS, Syktyvkar, 94-104 pp. [In Russian]. [ISBN 978-5-7934-0317-7].
- Zheleznova G, Shubina T (2012) Mosses of the Komi Republic (Russia). Black Sea Botanical Journal 8 (2): 164-170. [In Russian].

- Zheleznova G, Shubina T, Panova V (2013) Mosses of the Yugyd Va National Park. In: Degteva S, Patova E, Kulyugina E (Eds) Biodiversity of the Far North ecosystems: inventory, monitoring, protection. Reports of the II Russian scientific conference. II Russian scientific conference Biodiversity of the Far North ecosystems: inventory, monitoring, protection, Syktyvkar, June 3-7, 2013. Institute of Biology Komi Sci. Centre Ur. Br. RAS, Syktyvkar, 92-95 pp. [In Russian]. URL: <a href="http://ib.komisc.ru/add/conf/tundra/">http://ib.komisc.ru/add/conf/tundra/</a> [ISBN 978-5-89606-505-0].
- Zheleznova G, Shubina T, Degteva S (2015a) Protected mosses of Pechora-Ilych state biosphere reserve and Yugyd Va National Park. In: Degteva S, Ogrodovaya L, Sterlyagova I (Eds) Current state and prospects of development of the network of specially protected natural areas of the European North and the Urals. Proceedings of the Russian scientific conference. Current state and prospects of development of the network of specially protected natural areas of the European North and the Urals, Syktyvkar, November 23-27, 2015. Institute of Biology Komi Sci. Centre Ur. Br. RAS, Syktyvkar [In Russian]. URL: <a href="https://ib.komisc.ru/phocadownload/conference/oopt-2015-proceedings.pdf">https://ib.komisc.ru/phocadownload/conference/oopt-2015-proceedings.pdf</a>
- Zheleznova G, Shubina T, Degteva S, Dubrovsky Y, Pystina T (2015b) On the moss flora of the Yugyd Va national park (Malyi Patok river basin, Subpolar Urals).
   Proceedings of the Komi Science Centre of the Ural Division of the Russian Academy of Sciences (4(24))28-37. URL: <a href="http://www.izvestia.komisc.ru/archive/i24">http://www.izvestia.komisc.ru/archive/i24</a> ann.files/
   zheleznova.pdf
- Zheleznova G, Shubina T, Degteva S (2016) On the bryoflora of the Shchugor river basin (South of the Yugyd Va National Park). In: Degteva S, Ashihmina T, Domracheva L, Kondakova L, Shirokih I, Dabah E, Domnina E, Kantor G, Ol'kova A, Pestov S, Skugoreva S, Timonov A (Eds) Biodiagnostics of the state of natural and technogenically disturbed systems. Proceedings of the Russian scientific conference. Institute of Biology Komi Sci. Centre Ur. Br. RAS, Kirov, 152–154 pp. [In Russian]. URL: <a href="http://proborshevik.ru/wp-content/uploads/2017/12/Dalke\_IV\_e\_a\_Kirov\_2016.pdf">http://proborshevik.ru/wp-content/uploads/2017/12/Dalke\_IV\_e\_a\_Kirov\_2016.pdf</a> [ISBN 978-5-9908874-7-3].
- Zheleznova G, Shubina T (2018) Mosses of the basins of the Shugor and Podcherem river basins (the Subpolar and Northern Ural mountains). In: Muhin V, Saksonov S, Baranova O, Tretyakova A (Eds) Ecology and geography of plants and plant communities. Proceedings of the IV International scientific conference. Ecology and geography of plants and plant communities. Liberal Arts University, Yekaterinburg [In Russian]. URL: <a href="https://elibrary.ru/item.asp?id=35346418">https://elibrary.ru/item.asp?id=35346418</a> [ISBN 978-5-7741-0341-6].
- Zheleznova G, Shubina T, Degteva S, Rubtsov M, Chadin I (2018) Moss occurrences in Yugyd Va National Park, Subpolar and Northern Urals, European North-East Russia.
   Institute of Biology of Komi Scientific Centre of the Ural Branch of the Russian Academy of Sciences https://doi.org/10.15468/KFEUGM

# Supplementary material

Suppl. material 1: Mosses checklist of Yugyd Va National Park, Subpolar and Northern Urals, European North-East Russia doi

Authors: Zheleznova G, Shubina T, Chadin I

Data type: species checklist

**Brief description:** This file contain checklist of moss flora of Yugyd Va National Park, located in the Subpolar and Northern Urals, European North-East Russia (Russian Federation, Komi Republic). It summarises data noted by long-term bryological explorations in remote areas of the Subpolar and Northern Urals from 1943 to 2015 and from studies published since 1915.

Download file (28.00 kb)