

Data Paper

Swallowtail butterflies (Lepidoptera: Papilionidae) species diversity and distribution in Africa: The Papilionidae collection at the National Museums of Kenya, Nairobi, Kenya

Esther Kioko[‡], Alex Mutinda Musyoki[‡], Augustine Luanga[‡], Mwinzi Duncan Kioko[§], Esther Wangui Mwangi[‡], Lawrence Monda[‡]

‡ National Museums of Kenya, Nairobi, Kenya § University of Nairobi, Nairobi, Kenya

Corresponding author: Esther Kioko (kiokoesther08@gmail.com)

Academic editor: Martin Wiemers

Received: 30 Jan 2020 | Accepted: 19 Mar 2020 | Published: 02 Apr 2020

Citation: Kioko E, Musyoki AM, Luanga A, Kioko MD, Mwangi EW, Monda L (2020) Swallowtail butterflies (Lepidoptera: Papilionidae) species diversity and distribution in Africa: The Papilionidae collection at the National Museums of Kenya, Nairobi, Kenya. Biodiversity Data Journal 8: e50664. <u>https://doi.org/10.3897/BDJ.8.e50664</u>

Abstract

Background

Species data from the Museum collections have been shown to be of great value as a tool for prioritising conservation actions in Africa (Fjeldsa and Tushabe 2005). The National Museums of Kenya (NMK) have an entomology collection, housed in 4,000 drawers in cabinets that contain over 1.5 million specimens, including the largest butterfly collection in Africa (Arnett et al. 1997). Lampe and Striebing (2005) demonstrated how to digitise large insect collections in order to make their associated label data into databases that can be used for functions, such as creating distribution maps. The NMK's swallowtail butterflies' collection had not been digitised and thus there was a need to capture the label data to create a database that can be used for mapping the distribution of the species in Kenya and elsewhere. These data have addressed one of the most significant challenges to insect conservation i.e. the lack of baseline information concerning species diversity and

© Kioko E et al. This is an open access article distributed under the terms of the Creative Commons Attribution License (CC BY 4.0), which permits unrestricted use, distribution, and reproduction in any medium, provided the original author and source are credited.

distribution (Summerville and Crist 2003). These data have provided key historic papilionid species diversity and distribution data that can be used to monitor their populations, as butterflies are declining due to changes in land use, intensive agriculture and pestcide use, diseases and pest and climate change (Potts et al. 2016; Bongaarts 2019). The publication of the occurrence data records in GBIF has been undertaken, thus making the data available to a wider audience and promoting availability for use.

New information

The swallowtail butterflies collection at the National Museums of Kenya was digitised from 2017–2019 and this paper presents details of the Papilionid collection at the Zoology Department, NMK, Nairobi, Kenya.

The collection holds 7,345 voucher specimens, consisting of three genera and 133 species. The collection covers the period between 1850 to 2019.

The distribution of the swallowtail butterflies, housed at the NMK, covers East Africa with 88%, Central Africa (6%), Western Africa (4%) and Southern Africa (2%).

Keywords

Swallowtail butterflies, Papilionidae, species diversity, distribution, Africa, National Museums of Kenya, Kenya

Introduction

Butterflies carry out essential ecosystem services which are necessary for human and environmental health. Butterflies are amongst the greatest number of flower visitors (Rader et al. 2015) and are important in the pollination of many leading cash crops globally. These pollinating insects have been undergoing a decline in abundance, occurrence and diversity in many parts of the world (Ollerton et al. 2014; Potts et al. 2016). According to Lawton et al. (1998), butterfly species richness in tropical forests decreases with anthropogenic disturbance. Butterflies are also key indicator species. According to Thomas (2005), butterflies can be used as indicator species since they are susceptible to their habitat patterns and fragmentation. Some butterfly species are disturbance-tolerant and can be found in areas altered by humans and are effectively tolerant to removal of the native vegetation (Davros et al. 2006). However, habitat-sensitive species have more specific requirements for habitat and vegetation composition to suit the needs of their other life stages and are often found only in relatively natural areas with native vegetation. In tropical forests, butterfly species richness has been shown to decrease with anthropogenic disturbance (Lawton et al. 1998). Heikkinen et al. (2009) showed that change in climatic parameters, such as increasing temperature, humidity and rainfall, could affect butterfly distribution. Though butterflies play important roles in the ecosystem in pollination and as indicator species, data for their diversity and abundance are limited. This project was undertaken to mine data from the NMK collection to make data available on the diversity and abundance of swallowtail butterfly species.

General description

Purpose: To create a freely accessible online resource for users.

Project description

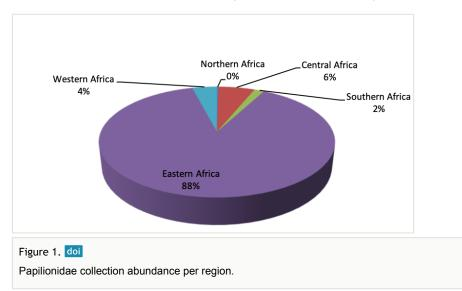
Title: Assessment of Lepidoptera Pollinator Species Diversity Data in East Africa

Personnel: Data mining from the National Museums of Kenya collection and additional field data from the Taita Hills ecosystem that forms the northernmost Eastern Arc Mountains was carried out by Esther N. Kioko, Alex M. Musyoki, Augustine Luanga, Duncan Mwinzi and others. Bioinformatics support for the data to be accessed online was provided by Esther W. Mwangi and Lawrence Monda.

Funding: The project is supported by the JRS Biodiversity Foundation, USA

Sampling methods

Study extent: The localities from which the Papilionidae specimens were collected are from all over Africa with East Africa leading with 88% as shown in Fig. 1.



Sampling description: Papilionidae specimens housed at the NMK Invertebrate collection are as a result of multiple field expeditions and research projects. Most of the specimens lack information on the sampling protocol and, in case a certain method was used, then it

was not indicated on the specimen label. The specimens were first catalogued and pinned; they were then preserved by drying in an oven.

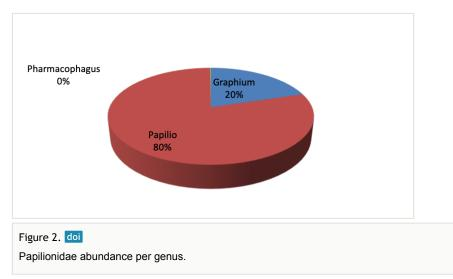
Quality control: Once a specimen was brought to the invertebrate collection, taxa experts revised the associated metadata i.e. species name (taxonomy) and locality. The geographical coordinates that were lacking, as is the case with old museum specimens, were obtained using a georeferencing webservice GEOLocate (Rios 2014). Verification of the taxonomic names was done by checking against the Butterflies of Kenya guide by Larsen (1996).

Geographic coverage

Description: The digitised swallowtail butterflies voucher specimens are all from Africa with East Africa at 88%, Central Africa (6%), Western Africa (4%) and Southern Africa (2%) as shown in Fig. 1.

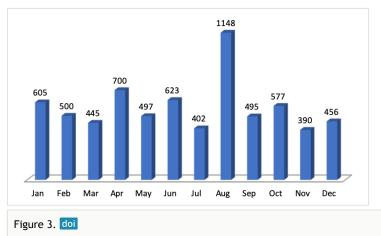
Taxonomic coverage

Description: There are 7,345 Papilionidae voucher specimens that have been digitised and published in GBIF through the National Museums of Kenya's Integrated Publishing Toolkit (IPT) (Kioko et al. 2020). They belong to three tribes, namely Leptocircini, Papilionini and Troidini. The specimens belong to three genera: *Graphium, Papilio* and *Pharmacophagus* and consist of 133 species. The genus *Papilio*, belonging to tribe Papilionini, has 97 species out of 185 possible species represented in 5,847 specimens; this is followed distantly by the genus *Graphium*, belonging to the Leptocircini tribe, with 35 species out of a possible 80 species represented by 1,486 voucher specimens. The genus *Pharmacophagus*, belonging to tribe Troidini, has only one species represented by 12 voucher specimens (Fig. 2).



Temporal coverage

Notes: The dates of the digitised papilionid collection ranged from April 1850 to May 2019. The voucher specimens were collected throughout the year with the highest collection numbers being in August with a record of 1,148 specimens, while the fewest being in November with 390 specimens, as shown in Fig. 3.



Papilionidae abundance at NMK collection monthwise.

Collection data

Collection name: Invertebrate

Collection identifier: <u>https://www.gbif.org/grscicoll/collection/6c4bc956-850c-4f9e-</u> b02f-9244a4376e30

Specimen preservation method: Pinned

Curatorial unit: Species collecting event

Usage rights

Use license: Creative Commons Public Domain Waiver (CC-Zero)

Data resources

Data package title: Lepidoptera

Alternative identifiers: https://doi.org/10.15468/a1lgqs

Number of data sets: 1

Data set name: Occurrence data of swallowtail butterflies (Lepidoptera: Papilionidae) in the National Museums of Kenya Zoological collection in Nairobi

Download URL: https://www.gbif.org/dataset/3008196f-5ffc-496d-b11d-57f2124ee06b

Data format: Excel

Description: This resource is a digitised format of data on the occurrence of swallowtail butterfly species, housed in the Invertebrate Zoology Section, Zoology Department, National Museums of Kenya.

Column label	Column description
occurrenceID	An identifier for the Occurrence (as opposed to a particular digital record of the
	occurrence).
type	The nature or genre of the resource.
language	Language of the resource.
institutionCode	The name (or acronym) in use by the institution having custody of the object(s) or information referred to in the record.
collectionCode	The name, acronym, coden or initialism identifying the collection or dataset from which the record was derived.
basisOfRecord	The specific nature of the data record.
catalogNumber	An identifier (preferably unique) for the record within the dataset or collection.
individualCount	The number of individuals represented, present at the time of the Occurrence.
organismQuantity	A number or enumeration value for the quantity of organisms.
organismQuantityType	The type of quantification system used for the quantity of organisms.
year	The four-digit year in which the Event occurred, according to the Common Era Calendar.
month	The ordinal month in which the Event occurred.
day	The integer day of the month on which the Event occurred.
higherGeography	A list (concatenated and separated) of geographic names less specific than the information captured in the locality term.
continent	The name of the continent in which the Location occurs.
countryCode	The standard code for the country in which the Location occurs.
locality	The specific description of the place.
verbatimElevation	The original description of the elevation (altitude, usually above sea level) of the Location.
verbatimCoordinateSystem	The spatial coordinate system for the verbatimLatitude and verbatimLongitude or the verbatimCoordinates of the Location.

decimalLatitude	The geographic latitude (in decimal degrees, using the spatial reference system given in geodeticDatum) of the geographic centre of a Location.
decimalLongitude	The geographic longitude (in decimal degrees, using the spatial reference system given in geodeticDatum) of the geographic centre of a Location.
geodeticDatum	The ellipsoid, geodetic datum or spatial reference system (SRS) upon which the geographic coordinates given in decimalLatitude and decimalLongitude as based.
georeferencedBy	A list (concatenated and separated) of names of people, groups or organisations who determined the georeference (spatial representation) for the Location.
georeferencedDate	The date on which the Location was georeferenced.
scientificName	The full scientific name, with authorship and date information, if known.
higherClassification	A list (concatenated and separated) of taxa names terminating at the rank immediately superior to the taxon referenced in the taxon record.
kingdom	The full scientific name of the kingdom in which the taxon is classified.
phylum	The full scientific name of the phylum or division in which the taxon is classified.
class	The full scientific name of the class in which the taxon is classified.
order	The full scientific name of the order in which the taxon is classified.
family	The full scientific name of the family in which the taxon is classified.
genus	The full scientific name of the genus in which the taxon is classified.
specificEpithet	The name of the first or species epithet of the scientificName.
infraspecificEpithet	The name of the lowest or terminal infraspecific epithet of the scientificName, excluding any rank designation.
taxonRank	The taxonomic rank of the most specific name in the scientificName.
nomenclaturalCode	The nomenclatural code (or codes in the case of an ambiregnal name) under which the scientificName is constructed.
licence	A legal document giving official permission to do something with the resource.
modified	The most recent date-time on which the resource was changed.
references	A related resource that is referenced, cited or otherwise pointed to by the described resource.
institutionID	An identifier for the institution having custody of the object(s) or information referred to in the record.
recordedBy	A list (concatenated and separated) of names of people, groups or organisations responsible for recording the original Occurrence.
eventDate	The date-time or interval during which an Event occurred.
country	The name of the country or major administrative unit in which the Location occurs.

Additional information

Africa is home to a rich biodiversity of butterflies that provide critical ecosystem services. However, most ecosystems in the continent are facing threats, including land use change, over-exploitation, environmental pollution, invasive alien species and climate change amongst others. These threats are leading to biodiversity loss and the need for data evidence to support decision-making on biodiversity conservation is critical. This paper has addressed the current limited capacity in publishing and using Digital Accessible Knowledge (DAK) to provide information for decisions on biodiversity conservation and sustainable use. The papilionid occurrence data forms a crucial baseline data that can be used for monitoring biodiversity trends and providing information about conservation decision-making processes.

Acknowledgements

We acknowledge and thank the JRS Biodiversity Foundation for the financial support that has facilitated this work. We thank the NMK management for the support that was given to this work.

Author contributions

Esther Kioko conceived the study, collected field and collection data and wrote the manuscript; Alex Mutinda collected field and collection data, analysed data, reviewed and edited the manuscript; A. Luanga and D. Mwinzi collected field and collection data; Esther Mwangi and Lawrence Monda provided bioinformatics skills, reviewed and edited the manuscript. All authors contributed to the manuscript.

References

- Arnett RH, Samuelson GA, Nishida GM (1997) The insect and spider collections of the world. CRC Press LLC.
- Bongaarts J (2019) IPBES, 2019. Summary for policymakers of the global assessment report on biodiversity and ecosystem services of the Intergovernmental Science-Policy Platform on Biodiversity and Ecosystem Services. Population and Development Review 45 (3): 680-681. <u>https://doi.org/10.1111/padr.12283</u>
- Davros NM, Debinski DM, Reeder KF, Hohman WL (2006) Butterflies and continuous conservation reserve program filter strips: landscape considerations. Wildlife Society Bulletin 34 (4): 936-943.

https://doi.org/10.2193/0091-7648(2006)34[936:baccrp]2.0.co;2 Fjeldsa J, Tushabe H (2005) Complementary of species distribution as a tool for

 Fjeldsa J, Tushabe H (2005) Complementary of species distribution as a tool for prioritising conservation actions in Africa: Testing the efficiency of using coarse-scale distribution data. Springer.

- Heikkinen R, Luoto M, Leikola N, Pöyry J, Settele J, Kudrna O, Marmion M, Fronzek S, Thuiller W (2009) Assessing the vulnerability of European butterflies to climate change using multiple criteria. Biodiversity and Conservation 19 (3): 695-723. <u>https://doi.org/ 10.1007/s10531-009-9728-x</u>
- Kioko E, Musyoki A, Luanga A, Nyangena L (2020) Occurrence data of Swallowtail butterflies (Lepidoptera:Papilionidae) in the National Museums of Kenya Zoological collection in Nairobi. 1.6. National Museums of Kenya. URL: <u>https://doi.org/10.15468/ a1lgqs</u>
- Lampe K, Striebing D (2005) How to digitize large insect collections preliminary results of the DIG Project. African Biodiversity 385-393. <u>https://doi.org/10.1007/0-387-24320-8_38</u>
- Larsen TB. (1996) The butterflies of Kenya and their natural history. Oxford University
 Press
- Lawton JH, Bignell DE, Bolton B, Bloemers GF, Eggleton P, Hammond PM, Hodda M, Holt RD, Larsen TB, Mawdsley NA, Stork NE, Srivastava DS, Watt AD (1998) Biodiversity inventories, indicator taxa and effects of habitat modification in tropical forest. Nature 391 (6662): 72-76. <u>https://doi.org/10.1038/34166</u>
- Ollerton J, Erenler H, Edwards M, Crockett R (2014) Extinctions of aculeate pollinators in Britain and the role of large-scale agricultural changes. Science 346 (6215): 1360-1362. <u>https://doi.org/10.1126/science.1257259</u>
- Potts SG, Imperatriz-Fonseca VL, Ngo HT, Biesmeijer JC, Breeze TD, Dicks LV, Garibaldi LA, Hill R, Settele J, Vanbergen AJ, Aizen MA (2016) Summary for policymakers of the assessment report of the Intergovernmental Science-Policy Platform on Biodiversity and Ecosystem Services on pollinators, pollination and food production. www.ipbes.net. Accessed on: 2019-12-19.
- Rader R, Bartomeusi I, Garibaldi LA, Garratt MPD, Howlett BG, Winfree R, Cunningham SA, Mayfield MM, Arthur AD, Andersson GKS, Bommarco R, Brittain C, Carvalheiro LG, Chacoff NP, Entling M, Foully B, Freitas BM, Gemmill-Herren B, Ghazoul J, Griffin SR, Gross CL, Herbertsson L, Herzog F, Hipólito J, Jaggar S, Jauker F, Klein A-M, Kleijn D, Krishnan S, Lemos CQ, Lindström SAM, Mandelik Y, Monteiro VM, Nelson W, Nilsson L, Pattemore DE, Pereira NdO, Pisanty G, Potts SG, Reemer M, Rundlöf M, Sheffield CS, Scheper J, Schüepp C, Smith HG, Stanley DA, Stout JC, Szentgyörgyi H, Taki H, Vergara CH, Viana BF, Woyciechowski M (2015) Non-bee insects are important contributors to global crop pollination. Proceedings of the National Academy of Sciences 113 (1): 146-151. https://doi.org/10.1073/pnas.1517092112
- Rios NE (2014) Geolocate, a platform for georeferencing legacy collection data. GSA Annual Meeting, Vancouver, British Columbia, 2014.
- Summerville KS, Crist TO (2003) Determinants of lepidopteran community composition and species diversity in eastern deciduous forests: roles of season, ecoregion, and patch size. Oikos 100: 134-148. <u>https://doi.org/10.1034/j.1600-0706.2003.11992.x</u>
- Thomas JA (2005) Monitoring change in the abundance and distribution of insects using butterflies and other indicator groups. Philosophical Transactions of the Royal Society B: Biological Sciences 360 (1454): 339-357. <u>https://doi.org/10.1098/rstb.2004.1585</u>